Derecho Hazards in the United States

Walker S. Ashley

Climatology Research Laboratory, Department of Geography, The University of Georgia, Athens, Georgia

Corresponding author address:

Walker Ashley, Climatology Research Laboratory, Department of Geography, The University of Georgia, GG Building #204, Athens, GA, 30602-2502; washley@uga.edu

ABSTRACT

Convectively generated windstorms occur over broad temporal and spatial scales; however, the longer-lived, larger-scale, and most intense of these windstorms have been given the name "derecho." Utilizing an integrated derecho database including 377 events from 1986-2003, this investigation reveals the amount of insured property losses, fatalities, and injuries associated with these windstorms in the United States. Individual derechos have been responsible for up to 8 fatalities, 204 injuries, forest blowdowns affecting over 3,000 km² of timber, and estimated insured losses of nearly a \$0.5 billion. Findings illustrate that derecho fatalities occur more frequently in vehicles or while boating, while injuries are more likely to happen in vehicles or mobile homes. Both fatalities and injuries are most common outside the region with the highest derecho frequency. An underlying synthesis of both physical and social vulnerabilities is suggested as the cause of the unexpected casualty distribution. In addition, casualty statistics and damage estimates from hurricanes and tornadoes are contrasted with those from derechos to emphasize that derechos can be as hazardous as many tornadoes and hurricanes.

Keywords: Hazards, Weather Disasters, Windstorms, Derechos, Convective Systems, United States

During the summer, hikers and canoeists often flock to Minnesota's Boundary Waters Canoe Area Wilderness (BWCAW) to observe the beauty and tranquility of this remote land filled with picturesque lakes and forests. However, on the 4th of July weekend in 1999 the serenity so often identified with the region briefly gave way to a terrifying display of one of nature's most violent storms – a derecho.

On this holiday weekend, camp counselors Emily Boyd and Maddy Bennett were guiding a group of six teenage girls on a weeklong canoe exploration out of Moose Lake near Ely, Minnesota. Unknown to the group, a large windstorm producing gusts in excess of 40 m s⁻¹, had already cut a swath of damage across northern Minnesota and was heading straight for them. The group was canoeing on Knife Lake in the BWCAW around noon when threatening skies brought the group to shore. The group quickly beached their canoes and took cover in the form of the "lightning drill."

As the storm hit, Emily and Maddy quickly pulled the girls together and huddled over them. Watching trees crash around them, the two leaders hurried the group to an area that appeared safer near the water's edge. Although the storm seemed to last an eternity, blue sky appeared on the western horizon a mere 30 minutes later.

After the storm, the group returned back to the location where they had huddled to gather their life vests. To their shock, felled trees had crushed the vests. One can only imagine in horror what would have happened to the girls if Emily and Maddy had not moved them to the safer location. Emily later recalled that it was a "true miracle that no one died in the storm that day." Shocked, yet uninjured, the group spent the next two days paddling over 20 miles and making 6 portages for home. Regrettably, 25 other hikers and canoeists in the area were not as lucky and suffered injuries, including broken

backs and necks. During the next several days, rescue crews searched 2,200 campsites in the BWCAW and Superior National Forest, evacuating about 20 campers by air (Breining 2000).

Convectively generated windstorms occur over a wide array of temporal and spatial scales (Fujita 1978, Fujita and Wakimoto 1981, Golden and Snow 1991); however, the longer-lived, larger-scale, and most intense of these windstorms are termed "derechos" (Hinrichs 1888, Johns and Hirt 1987). The 4 July 1999 windstorm that swept through the BWCAW is an unforgettable example of the ferocity so often associated with derechos.

Johns and Hirt (1987), Johns (1993), and Wakimoto (2001) have claimed that derechos account for much of the structural damage and casualties resulting from convectively induced non-tornadic winds. Yet, to date, no study has examined the damage and casualty statistics from derechos.

As indicated by Fujita and Wakimoto (1981), Doswell (1994), Bentley and Mote (1998), and the 4 July 1999 derecho account above, the societal threat from these large windstorms appears to be comparable to the devastation induced by a hurricane and can exceed all but the most intense tornadoes. Changnon et al. (2001) suggest the threat from weather disasters, including derechos, is likely to grow because of a number societal factors, including rapid population growth and expansion together with increases in wealth, development, and urbanization. In order to illustrate the future risk and potential vulnerability of the U.S. population to these extreme windstorms, the following study reveals the hazards¹ associated with derechos by examining the climatology, casualty

¹ Derecho hazard encompasses some aspect of derecho climatology, but also includes the effect these storms have on people and the built environment. In terms of this study, a derecho hazard is defined as any derecho that results in a human casualty or any amount of reported economic damage. This is analogous to the "tornado hazard" description provided by Boruff et al. (2003).

statistics, and damage estimates of events that occurred during the 18-yr period 1986-2003. It is initially hypothesized that similar statistics from hurricanes and tornadoes, when contrasted with the derecho numbers, will indicate that derechos can be as hazardous, due to relatively high frequencies and large spatial extents, as some tornadoes and hurricanes.

BACKGROUND

In 1888, Iowa physical scientist Gustavus Hinrichs termed any convectively induced straight-line windstorm, or "straight blow of the prairie," a derecho (a Spanish derivative meaning "straight-ahead" or "direct") in correspondence with the Spanish derivative tornado (based on the Spanish word tornar - meaning to "to turn"). Fujita and Wakimoto (1981) recognized many of the same components of Hinrichs' definition, labeling these events as either a downburst cluster (major damage axis between 40 km-400 km) or for larger events, a family of downburst clusters (major damage axis of 400 km or more). Johns and Hirt (1987), in a study of 70 derechos in the early 1980s, developed specific criteria to define derechos utilizing contemporary terms and datasets. Broadly, Johns and Hirt (1987) defined the derecho to include any family of downburst clusters (Fujita and Wakimoto 1981) produced by an extratropical convective system. Specifically, using the National Climatic Data Center's (NCDC) publication Storm Data, the Storm Prediction Center's (SPCs; formerly the National Severe Storms Forecast Center) operational log of severe weather events, and National Weather Service (NWS) radar summary charts, John and Hirt (1987) developed formal derecho criteria (cf. their Section 2). Later studies by

Bentley and Mote (1998), Evans and Doswell (2001), Bentley and Sparks (2003), and Coniglio and Stensrud (2004) have utilized slightly differing criteria to define derechos.

U.S. derechos have been documented in the literature since the early 1980s (e.g., Johns and Hirt 1983); only recently have enough events been documented over a sufficient period to create an adequate climatology of these events. Bentley and Mote (1998) were the first to provide an initial climatology of these systems by examining 10yr of these events for all seasons from 1986-1995. Bentley and Sparks (2003) recently updated this climatology by appending the years 1996-2000, providing the basis for a 15yr climatology. These two studies identified the tendency for derechos to occur in specific seasonal corridors in the eastern two-thirds of the U.S. A separate study by Coniglio and Stensrud (2004) attempted to further identify the climatology of derechos by systematically classifying, based on specific intensity classifications (cf. their Table 1), 244 derechos from 1986-2001.

The climatologies presented by Bentley and Mote (1998), Bentley and Sparks (2003), and Coniglio and Stensrud (2004) do contain minor differences but, in general, substantiate each other in regard to the relative spatial and temporal distributions. Nevertheless, none of the studies could be considered a definitive climatology because of issues regarding the severe storm wind event database (e.g., see Doswell and Burgess 1988, Weis et al. 2002, and Schaefer et al. 2003) and the varying criteria utilized. However, these studies have had some success attempting to capture the character and long-term variation of derechos. In order to generate a more thorough climatology, the examination of many more years of derecho activity in the U.S. will be needed (Bentley and Sparks 2003). Numerous observational studies since the late 1980s (e.g., Johns and Hirt 1987, and Johns et al. 1990, Johns 1993, Bernardet and Cotton 1998, Bentley and Mote 2000a, Bentley et al. 2000, Evans and Doswell 2001, Coniglio et al. 2004) have analyzed the synoptic and mesoscale environments of squall line and bow echo-producing mesoscale convective systems (MCSs), including those that have produced derechos. Others (e.g., Rotunno et al. 1988, Weisman 1992, 1993, Coniglio and Stensrud 2001, Gale et al. 2002) have utilized numerical simulations to investigate synoptic, mesoscale, and storm-scale features that produce the convective systems that routinely generate derechos.

Through this brief review, it is evident that a considerable amount of research within the meteorological community has led to an increased knowledge of derecho environments, climatology, and an enhanced understanding of the dynamics and features of their parent convective systems. Yet, no study has examined thoroughly the hazards associated with derechos. Therefore, this investigation examines the casualty and damage produced by derechos in order to provide researchers, policy makers, and emergency managers with valuable information regarding the often-overlooked extreme straight-line windstorms known as derechos.

RESEARCH METHODOLOGY

Derecho dataset

The contiguous U.S. derecho dataset utilized in this study was compiled through several sources including two long-term climatological studies – Bentley and Sparks (2003) and Coniglio and Stensrud (2004). First, a dataset containing 230 derechos identified by Bentley and Mote (1998) and Bentley and Sparks (2003) for the period 1986-2000 was obtained (M. L. Bentley personal communication). Data utilized in the Bentley and Mote (1998) and Bentley and Sparks (2003) studies were derived from the SPC's on-line database of severe convective wind gusts and the SPC's *SeverePlot* software (Hart 2000). Bentley and Mote and Bentley and Sparks (2003) modified existing derecho identification methods proposed by Johns and Hirt (1987) in order to facilitate analysis of the large dataset (cf. their Table 1 or Coniglio and Stensrud's (2004) Table 1).

Second, a derecho database produced by Michael Coniglio of the Cooperative Institute for Mesoscale Meteorological Studies, consisting of 244 events from 1980-2001, was acquired via the Internet². This database has been employed in studies by Coniglio and Stensrud (2004) and Coniglio et al. (2004). Coniglio compiled the database (hereafter Coniglio and Stensrud (2004) dataset) utilizing the SPC's severe convective wind database, *SeverePlot* software, and available radar data.

In addition to the Bentley and Sparks (2003) and Coniglio and Stensrud (2004) derecho datasets, the author examined all derecho literature and documented any missing derechos not revealed by the aforementioned climatological studies. Finally, several additional events (e.g., 13 March 1993) were added where the Johns and Hirt (1987) length criteria were not met (e.g., squall line crossing the relatively narrow Florida peninsula), but were indeed derechos. Finally, the author documented derechos from 2002 and 2003 by examining the SPC's daily on-line severe storm reports, SPC's severe thunderstorm event database, *Storm Data*, and *SeverePlot*.

² This dataset is available via the Internet at

<http://www.nssl.noaa.gov/users/mcon/public_html/derlist.htm>

In order to be consistent with the derecho identification methodology outlined by Coniglio and Stensrud (2004), all derechos that were previously not identified utilizing radar data (namely, those events identified by Bentley and Mote (1998) and Bentley and Sparks (2003)) were verified using available radar resources from NCDC, SPC, and NASA's Global Hydrology Resource Center. All events in the database were scrutinized in order to make sure that multiple swaths of damage were a part of the same MCS as indicated by the radar data. Events that did not verify were removed from the dataset.

Additionally, no attempt was made to include the requirement of a minimum of three 33 m s⁻¹ wind gust reports as originally suggested by Johns and Hirt (1987). There appear to be a number of unresolved issues that suggest that the inclusion of the 33 m s⁻¹ wind gust criteria may promote irregularities and biases in the dataset. These unresolved issues include population biases (Johns and Evans 2000), changes in the verification practices (Schaefer et al. 2003), significant irregularities in extreme wind gust data when examined by NWS county warning areas of responsibility (Weiss et al. 2002; Ashley unpublished research), and the fact that Hinrichs (1888) and Fujita and Wakimoto (1981) make no reference to wind gust magnitudes in defining a derecho or a series of downburst clusters (Bentley and Mote 2000b). Consequently, a set of consistent criteria (Table 1) without this secondary wind requirement was employed to construct the derecho dataset. This set of criterion is analogous to that proposed and utilized by Bentley and Mote (1998), Bentley and Sparks (2003), Evans and Doswell (2001), Coniglio and Stensrud (2004), and Coniglio et al. (2004).

After all events from the aforementioned sources were compiled, the datasets were compared and crosschecked in order to facilitate the formation of a single, unified dataset for use in this study. After the derecho track information (i.e., start/end locations and times) was assembled, an effort was made to attain all severe wind reports associated with each derecho. The track data were utilized to extract individual severe wind report data from *SeverePlot* and *Storm Data*. This allowed for the compilation of each wind report location, time, type, and intensity (if applicable) associated with each event for the entire dataset. In the case of differing start (end) times obtained from coinciding Bentley and Sparks (2003) and Coniglio and Stensrud (2004) events, the earliest (latest) wind report obtained from the two primary datasets was utilized for identifying the derecho start (end) time and location. The extracted wind report data were imported into a geographic information system (GIS) in order to assure each event had spatial and temporal continuity. Through the procedures utilized above, a consistent derecho dataset has been derived for the U.S. utilizing consistent criteria (Table 1). In all, 377 events were identified for the 18-yr period 1986-2003, an average of nearly 21 events per year (Table 2).

In order to reveal spatial distributions of derechos in the U.S., wind damage and gust reports from each derecho were mapped onto 1° latitude x 1° longitude grid. Not unlike past studies (e.g., Bentley and Mote 1998, Coniglio and Stensrud 2004), the distributions were determined by counting the cells that contain at least one wind report from each event and then contouring the sum of each cell over a given temporal period utilizing inversed-distance interpolation technique (Davis 1986). This interpolation technique smoothes some maximum values and therefore may underestimate extreme values in the plots. For this reason, maximum values are indicated on maps where applicable.

Casualty data

Since 1959, *Storm Data* has been the primary source of severe event data utilized by meteorologists and climatologists for locating areas of storm damage and determining the number of casualties produced by significant weather events. The process by which these data are gathered has been reviewed by Curran et al. (2000; their Section 2) and Bentley et al. (2002).

Although *Storm Data* contains the best information on storms affecting the U.S., it is *not* all-inclusive owing to the difficulties inherent in the collection of these types of data. Several studies have illustrated the problems associated with *Storm Data*, although most have focused on the underreporting of casualties or damage produced by lightning (Curran et al. 2000) or hail (Changnon 1999). As with hail and lightning casualty tallies and damage estimates, derecho-related casualties and damage likely receive less attention than "large-impact" events such as floods, hurricanes, and tornadoes. Thus, absolute values obtained from *Storm Data* should be considered with caution (Curran et al. 2000). As with any significant weather event, deaths and injuries are more likely to be accurately reported than damage, which can involve intricate estimating procedures (Changnon 2003). Therefore, there is more confidence in the casualty data than the damage estimate data. Finally, there are a number of casualties that are indirectly related to the storm (e.g., casualties due to "clean-up" operations). These fatalities and injuries are not included in storm causality tallies.

Despite these inherent problems within *Storm Data*, it is the only consistent data source for storm-induced casualties for the period of record. In this study, the casualty information from *Storm Data* was utilized without alteration.

For a particular derecho event, *Storm Data* casualty statistics were coordinated with the derecho GIS wind report data to ensure that all casualties were a consequence of the straight-line winds from a corresponding derecho. Finally, fatality data were obtained and tabulated for both hurricanes (Tropical Prediction Center 2004) and tornadoes (*SeverePlot* and *Storm Data*) in an attempt to compare contiguous U.S. derecho fatalities with those attributable to hurricanes and tornadoes. Only hurricane fatalities produced by a landfalling or "near-miss" (i.e., in which the outer bands of the hurricane made it onto the contiguous U.S. shoreline) hurricane were included in the U.S. hurricane fatality statistics.

Finally, a similar interpolation procedure was utilized to reveal the spatial distribution of derechos was performed on the casualty data. In this case, the sum of all injuries on a $1x1^{\circ}$ grid was interpolated to illustrate the geographic patterns associated with derecho injuries.

Damage estimates

Storm Data is the primary U.S. government source of estimated storm-induced damage data available to researchers. Initially, *Storm Data* was utilized to estimate damage totals for derechos in this study. However, estimates extracted from *Storm Data* were promptly ruled inadequate because 1) damage estimates produced by NWS offices and compiled within the publication are arbitrary and subjective; 2) in few instances are NWS offices provided with legitimate damage estimates from necessary parties, emergency managers, or insurance companies; 3) reporting inconsistencies and a difference in reporting policies between NWS offices (R. L. Beasley personal

communication); and 4) lack of estimates for described damages. Therefore, a second, independent, record of estimated losses to the insurance industry was employed to provide a potential assessment of the insured losses due to derechos and to illustrate further the major drawbacks when estimating damage totals using solely the resources of *Storm Data*. These data – the Property Claims Service's (PCS) catastrophe database – were obtained from the Insurance Services Office, Inc (ISO; G. Kerney personal communication). The catastrophe database includes estimated industry-wide insurance payments for property lines of insurance covering fixed property, building contents, time-element losses, vehicles, and inland marine diverse goods and properties (ISO 2004). Crop losses due to perils are not included but insured farm buildings and equipment are included in the catastrophe estimates.

From 1986-1996, the PCS dataset identified an event (or series of related events) as a catastrophe if that storm episode caused over \$5 million in total insured property losses. In 1997, a shift was made from \$5 to \$25 million in order to adjust for the effects of inflation on the selection of catastrophes (Changnon 2001, ISO 2004). These data have been utilized in the past to estimate property losses resulting from thunderstorm perils (Changnon 2001) and hurricanes (Tropical Prediction Center 2004). Furthermore, a recent evaluation of loss data from natural hazards identified the PCS data as the nation's best available data (National Research Council 1999, Changnon 2001).

For each qualifying thunderstorm-caused catastrophe, the PCS dataset included the event's date(s), the conditions/perils causing the losses, and the amount of insured losses by state. Unfortunately, the insured losses are estimated for *all* storm perils, making it difficult to separate the cost of each peril (e.g., hail from wind). In effect, then, extracting

only derecho wind damage loss from the PCS estimates was not possible except in a single case (20 November 1989) where the only peril associated with the catastrophe was wind. In all other cases, losses from flooding, hail, and/or tornadoes were included in the catastrophe database. In these situations, only insured damage from derechos that *lack* considerable tornado, hail, and flood events were tallied utilizing the PCS data. In making this subjective judgment, the use of detailed verbal descriptions of damage that often accompany the events in *Storm Data*, the analysis utilities of NCDC's Severe Storm Event database, and the mapping utilities of *SeverePlot* were employed to assure that the damage losses were predominantly due to the straight-line winds associated with a derecho. Events that had substantial damage due to a tornado along the leading edge of a bow-echo producing system were *not* excluded. Conversely, events that had any significant (F2 or greater) tornadoes that were separate of the derecho-producing MCS and produced considerable damage were removed from the estimating procedure. Only 42 derechos met these criteria and were included in derecho insured loss analysis.

The aforementioned procedure indicates the difficulty in trying to estimate damage losses strictly from derechos. Estimating damage tallies from *any* storm peril is a subjective procedure (Changnon 2003). The estimates provided are utilized for comparative purposes and to obtain a sense of the damage potential from these extreme windstorms. The estimates are not intended to be accurate enough to provide precise, flawless derecho damage tallies.

For comparison purposes, the estimated loss data were adjusted for inflation (to 2003 dollars in this study) utilizing an implicit price deflator for gross national product, as reported in the Economic Report of the President (Office of the President 2004). Because

this study is not examining trends in normalized damage tallies, it is not as important to control for wealth or population as conducted in previous research on hurricanes and tornadoes (Pielke and Landsea 1998, Brooks and Doswell 2001).

RESULTS

Climatology

Studies by Bentley and Mote (1998), Bentley and Sparks (2003), and Coniglio and Stensrud (2004) have revealed the major geographical distributions and high-frequency corridors of derechos. However, each of the climatologies presented in the past have employed differing datasets and mapping techniques to reveal the distribution of derechos in the U.S. The jointly compiled dataset utilized in this study (i.e., including events from two recent long-term derecho climatologies – Bentley and Sparks (2003) and Coniglio and Stensrud (2004)) provides a unique opportunity to extend (i.e., with the addition of 2002-03 derechos) and briefly reevaluate the preexisting climatology of derechos. This process highlights the threat any one particular region of the U.S. has to derechos and subsequently may be employed to develop a risk-assessment of derechos.

When examining derechos for the entire year for the 18-yr period of record (Fig. 1), a similar derecho spatial pattern to that produced by Bentley and Sparks (2003; their Fig. 14) is evident. Prominent features in the derecho geographical distribution include 1) a southern Great Plains maximum located over the northeast portion of Oklahoma; 2) an axis of higher derechos frequencies extending from the Oklahoma maximum southeastward toward the southern Mississippi Valley region; and 3) a high-frequency axis that corresponds with Johns' (1982, 1984) northwest-flow severe weather events

extending from the upper Midwest into the Ohio Valley. The southern Great Plains maximum likely occurs since this region is affected by *both* cool and transition-season serial (Johns and Hirt 1987) events associated with traveling mid-latitude cyclones (Fig. 2.b) *and* warm-season, progressive (Johns and Hirt 1987) events (Fig. 2.a) while more poleward locales are affected by primarily warm-season, progressive events. Similar to the results of Bentley and Mote (1998) and Coniglio and Stensrud (2004), cool-season derecho maxima are found along the southern Mississippi Valley, while warm-season event maxima are found in the south-central Great Plains and the Ohio Valley.

Temporally, derechos are primarily warm-season events, with 69% of the events in the compiled dataset occurring between May and August during the 18-yr period (Fig. 3). As established in Bentley and Sparks (2003), May has the highest derecho monthly frequency with, on average, nearly five events occurring annually during this month.

Casualties

Summary studies of thunderstorm-induced, straight-line wind casualties are limited. In fact, most investigations that examine annual summaries of weather-related fatalities or injuries typically focus on floods, lightning, hurricanes, and/or tornadoes (e.g., Riebsame et al. 1986, Curran et al. 2000). Therefore, it is important to illustrate the hazards associated with derechos by first examining the number of casualties these events have produced in the past and compare those statistics with those of other thunderstormrelated perils.

Fatalities and injuries were tallied for all 377 derechos in the study. There were 153 fatalities during the 18-yr period of record (8.5 yr⁻¹) attributable to damaging straight-line

winds from derechos. The number of fatalities per year is highly variable – from 21 in 1998 to no fatalities in 1988. Examining the derecho fatalities spatially (Fig. 4) indicates an interesting distribution that does not necessarily correspond with derecho frequencies across the U.S (Fig. 1). Three northern states, Michigan (17 fatalities), New York (23), and Ohio (16), contain nearly 37 % of all derecho fatalities. This is somewhat counterintuitive as one would expect the highest fatality rates in regions with the greatest likelihood of derecho occurrences (i.e., across the south-central Great Plains). Several possible explanations could account for this unusual distribution, including: 1) the tendency for more outdoor-related activities (e.g., camping) in state parks and wilderness areas of Michigan and New York [increased vulnerability]; 2) boating activities along the Great Lakes [increased vulnerability]; 3) the increased likelihood of particularly intense, warm-season derechos across the northern-tier of the U.S. (Coniglio and Stensrud 2004) [increased vulnerability]; 4) a heightened awareness of severe storms by people in the southern Great Plains states due to the high frequency of extreme thunderstorm-related perils in this region [reduced vulnerability]; and 5) the existence of better warning systems in the southern Great Plains [reduced vulnerability]. Thus, it is possible that there is some underlying integration of both physical and social vulnerabilities attributable to the observed derecho fatality distribution (Riebsame et al. 1986).

When examining derecho fatalities by type, boating and vehicular deaths accounted for nearly 50% of all fatalities (Fig. 5). In the majority of cases, vehicular fatalities occurred in one of three ways: 1) overturned tractor semi-trailer; 2) felled tree landing on automobile; or 3) an automobile driven into a felled tree. Marine fatalities principally occurred as drownings when either sailing vessels or motorized boats were overturned due to high derecho winds.

The deadliest derechos on record include events occurring on 16 August 1997 (8 fatalities), 31 May 1998 (6), 15 July 1995 (6), 12 July 1995 (5), and 20 July 1987 (5). In terms of total casualties, there are several derechos that have caused over 100 reported casualties, including 31 May 1998 (210), 09 April 1991 (135), 04 June 1993 (110), and 10 February 1990 (103).

On average, 145 injuries per year were attributable to derechos; however, annual values were highly variable with a maximum of 606 injuries occurring in 1998 and a minimum of 3 injuries occurring in 1988 (Table 2). In terms of spatial distribution (Fig. 6), derecho injuries were clustered around several specific regions including 1) Lake Michigan; 2) the Interstate 95 corridor in the Northeast; 3) the Ohio River Valley; 4) the interior of the Southeast; and 4) the south-central Great Plains. Like fatalities, the higher frequency of injuries tends to occur outside of regions of the highest derecho frequency maxima. The states of Kentucky (333 injuries), Michigan (200), and Illinois (187) are highest in terms of derecho injuries.

Unlike fatalities, a considerable number of the injuries reported in *Storm Data* are not accompanied by a description of how the injuries occurred other than that they were caused by thunderstorm-related winds. In fact, nearly 40 % of all derecho injuries reported in *Storm Data* have no description of injury type. The remaining 60 % of injuries were classified according to how or where the injury occurred revealing a different distribution by type (Fig. 7) than derecho fatalities (Fig. 5). Injuries in mobile homes (23% of classifiable injuries) and vehicles (21% of classifiable injuries) lead all

other injury types by a considerable margin. Other high-frequency injury types (accounting for nearly 10% of classifiable injuries each) include camping, flying debris, permanent structures/homes, and temporary structures (i.e., recreational or special-event tents).

Comparing derecho casualties to those produced by all thunderstorm winds for the period 1993-2003 indicates that derechos *do not* account for the majority of casualties due to non-hurricane and non-tornadic winds. In terms of fatalities (injuries), derechos accounted for 38.8 % (39.9 %) of all fatalities (injuries) caused by thunderstorm winds during this 11-yr period.

Derecho, hurricane, and tornado casualty comparisons

In order to illustrate that derechos can be as hazardous as most hurricanes and tornadoes, a comparison between derecho-induced fatalities and those produced from contiguous U.S. hurricanes and tornadoes was constructed for the derecho dataset period of record (Table 3). Derecho fatalities exceed fatalities from F0 and F1 tornadoes by a wide margin but account for fewer deaths than those produced by F0, F1, and F2 tornadoes combined. If one considers that F0 and F1 tornadoes account for nearly 88 % of all U.S. tornadoes from 1986-2003, then derechos exceed the number of fatalities produced by most tornadoes.

Hurricane fatalities surpass those caused by derechos; though, if the anomalously high fatality rates from Floyd (56) and Fran (34) are removed, the fatality statistics are essentially comparable. It is important to consider that hurricane fatality statistics *include* deaths related to hurricane-spawned tornadoes, floods, and rip-tides. For this study, those deaths attributable to tornadoes embedded within or floods attributable to derechoproducing convective systems were not included. Hence, it is possible that fatalities from derechos exceed those fatalities induced solely by hurricane winds.

Damage estimates

Straight-line winds associated with derechos have been officially measured at over 60 m s⁻¹ (e.g., 64.4 m s⁻¹ on 22 April 1997, 67.5 m s⁻¹ on 16 July 1980), equivalent to the sustained winds of a Category 4 hurricane. A number of damage surveys from *Storm Data* suggest higher wind gusts have occurred with some events. Although most wind speeds in derechos never approach these levels of severity, the straight-line winds meeting even minimal derecho criteria (26 m s⁻¹) can topple trees onto automobiles, overturn tractor semi-trailers, or damage mobile homes. Undoubtedly, derechos have the ability to produce substantial damage in regions impacted by these events.

Previous studies that have documented derechos have very limited descriptions regarding damage summaries or estimates. When estimates are presented for events, they are typically deduced from *Storm Data*. There is only one case in the literature that highlights, in detail, the damaging potential of a derecho. Fujita and Wakimoto (1981) provided extensive documentation of the 16 July 1980 derecho that produced widespread damage across large areas of Michigan, Illinois, Wisconsin, and Minnesota. They indicated that this storm produced approximately \$650 million in damage as it traversed the four-state region. Accounting for inflation (to 2003 dollars), this storm produced an estimated \$1.3 billion in damage from strictly straight-line winds. This estimate exceeds many damage tallies from U.S. hurricanes and is larger than the inflation-adjusted damage estimates from all major tornadoes that have affected the U.S. since 1890 (Brooks and Doswell 2001). This single event illustrates that derecho damage can exceed the damage from most hurricanes and tornado events affecting the contiguous U.S.

Unfortunately, detailed damage summaries as that provided by Fujita and Wakimoto (1981) are not available for other derechos. Therefore, the PCS catastrophe dataset was employed to estimate the impact derechos have had on the insured built environment. In total, 206 of the 377 derechos in the dataset (54.6%) were associated with 129 separate PCS catastrophe events. All thunderstorm perils (flooding, hail, tornadoes, and wind) associated with these 129 catastrophe events were responsible collectively for nearly \$33 billion (2003 dollars) in insured losses. In some cases multiple derechos (i.e., derecho "families" (Bentley and Sparks 2003, Ashley et al. 2003)) were a part of the same PCS defined catastrophe.

A detailed process was utilized to extract PCS damage estimates for derechos. Estimated insured losses due to derechos are provided to illustrate the devastating impact these events can have on the built environment and compare these statistics with analogous data from U.S. hurricanes. A number of extremely intense derechos or families (e.g., 08 July 1993, 15 May 1998 family, 4-7 July 2003 family) were excluded from this analysis because these events were accompanied by considerable damage produced by flooding, hail, or tornadoes and, therefore, could not be accurately assessed for damages solely due to derecho winds. Hence, the "high-end" damage potential of the most intense derechos is likely not illustrated in this analysis. In all, nine derechos and derecho families producing more than \$100 million in insured losses were identified from the methods utilized in this study (Table 4). The costliest derecho identified was the 31 May 1998 event that affected the Great Lakes region. This event was responsible for \$432 million in insured property losses across the states of Minnesota, Wisconsin, and Michigan. Interestingly, this is the only event in which *Storm Data* property damage estimates exceeded values obtained from the insured losses estimated from PCS. In all other derecho cases from 1996-2002, PCS estimates exceed, in some instances, by an order of magnitude, the estimates provided by *Storm Data*. *Storm Data* accounts for only 39.6 % of the PCS damage losses from the 27 events in which both *Storm Data* and PCS data were available. This is especially troubling since *Storm Data* estimates account for both insured and non-insured losses while PCS data report only insured losses. This suggests that estimated damage totals from derechos can not be deduced from *Storm Data*.

The PCS catastrophe database includes insured losses from hurricanes and is the primary dataset employed by NOAA's Tropical Prediction Center to estimate damage from Hurricanes. [The Tropical Prediction Center utilizes a 2:1 ratio to estimate *total* damage from hurricanes and therefore multiplies the PCS insured loss estimate by two to obtain a Hurricane total (J. L. Beven personal communication). Since there is no published reasearch to support this ratio, it was not utilized in this study.] The most damaging hurricanes affecting the U.S. from 1986-2003 were compared to the estimated insured damages from derechos obtained from this study (Table 5). Clearly, certain hurricanes (e.g., Andrew, Hugo, etc.,) are in a category unto themselves and result in enormous insured damage estimates. However, individual derechos or families of

derechos appear to approach the damage potential of some of the most damaging hurricanes in the 18-yr period of record. For example, the 31 May 1998 case exceeded estimates from Hurricane Erin and Bonnie and approached the insured losses produced by Hurricane Lilly. It is likely that other extreme derechos events have exceeded the 31 May 1998 case (e.g., 16 July 1980) and are comparable to the most damaging hurricanes in U.S. record.

Forest blowdowns

Not included in either PCS or *Storm Data* estimates is the impact derechos have on both private and public forests throughout the U.S. Several derechos have produced extensive forest blowdowns including the "Independence Day Downbursts" of 04 July 1977 (3440 km² of forest affected; see Fujita 1985), the two Minnesota derechos of 13 and 14 July 1995 (810 km² destroyed; *Storm Data* 1995), the "Adirondack" derecho of 15 July 1995 (3642 km² affected; 505 km² sustaining moderate to severe damage; *Storm Data* 1995), and the "Boundary Waters" derecho of 04 July 1999 (2691 km² affected; 1934 km² destroyed; Parke and Larson 2004, Price and Murphy 2003). The meteorological community often labels these blowdown events as Pakwashs after the Pakwash Provincial Forest in Northwest Ontario, Canada, that was impacted severely by a derecho that occurred on 18 July 1991 (Cummine et al. 1992). Derecho-produced blowdowns have altered forest landscapes and community dynamics by influencing tree mortality rates, reducing tree size and structure, decreasing forest diversity, and modifying species composition by advancing succession status (Peterson 2000). The financial impact these events have on forests is difficult to approximate. Some assessments have been provided including a monetary estimate of the impact the 15 July 1995 derecho had on the Adirondack Park in New York. The New York Department of Environmental Conservation indicated that the timber damage due to the derecho was estimated at 1 billion board feet with an estimated value of \$234 million (2003 dollars; *Storm Data* 1995). Unfortunately, damage to forests is not the only hazard realized by these events. In some cases, campers and hikers visiting these forests during the height of the tourist season have been killed or seriously injured by derecho-felled trees.

Derechos have even sparked intense political debates at the state and national levels regarding what to do with the disturbed forests left in the wake of these windstorms. Both the "Adirondack" and "Boundary Waters" derechos were responsible for extremely contentious debates on whether salvage logging operations should be permitted in public forests after large blowdowns. In the case of Adirondack Park, salvage operations had been in place for nearly 50 years on the grounds of fire prevention and forest conservation. However, following the assessment of state conservation officers and consulting ecologists, the State of New York enacted to forgo salvaging operations in the Adirondack forest after the derecho. The final assessment concluded that the large forest disturbance produced by the derecho should be treated as a normal ecosystem process (Robinson and Zappieri 1999).

Finally, the potential for catastrophic fires in forests affected by derechos is often extremely high due to dramatic increases in the volatility and fuel loading brought about by the felled timber. For example, the U.S. Forest Service Fuels Risk Assessment report detailing the 04 July 1999 derecho impacts on the BWCAW suggested that it is not a matter of if, but when, a large significant wildland fire will threaten the wilderness (Leuschen et al. 2001).

SUMMARY AND CONCLUSIONS

Assessing the human and economic impacts of derechos has received considerable less attention in comparison to "large-impact" events such as floods, hurricanes, and tornadoes. By consolidating and extending the record of U.S. derechos, this investigation quantitatively and qualitatively revealed the impacts derechos have had on the nation from 1986-2003. Results indicate that derecho hazards (defined as derechos that result in injury, death, or economic loss) can be as substantial as hurricanes and tornado hazards.

For the 18-yr period investigated, derechos were responsible for 153 fatalities and over 2,600 injuries. These casualties were highly variable yet appeared to be coupled with the corresponding annual frequency in derechos. Derecho fatalities are comparable to those produced by recent U.S. hurricanes and exceed the fatalities caused by more than 88 % of the tornadoes that have affected U.S from 1986-2003. Individually, derechos were responsible for up to 8 fatalities and 204 injuries indicating that these storms can have a substantial human impact. Derecho fatalities have a propensity to occur more frequently in vehicles or while boating, while injuries are more likely to happen in vehicles or mobile homes. Both fatalities and injuries are more inclined to occur outside of the region that possesses the highest derecho frequency. An underlying synthesis of both physical and social vulnerabilities is suggested as the cause for the casualty distribution. Contrary to assertions in previous studies (Johns and Hirt 1987, Johns 1993,

Wakimoto 2001), results from this investigation suggest that derechos do not account for a majority of the casualties owing to convectively induced non-tornadic winds.

Utilizing catastrophe statistics compiled from the insurance industry, this investigation was able to obtain a sense of the financial impact derechos can incur. Damage estimates obtained from the PCS insurance catastrophe database were compared with similar figures from *Storm Data* to reveal inadequacies in the U.S. government's only publication estimating losses from natural disasters. Results suggest that *Storm Data* severely undercounts derecho damage totals (in some cases, by an order of magnitude) and is therefore inadequate for estimating damage totals from derechos. It is likely that *Storm Data* is not practicable for estimating damage totals for other thunderstorm-related perils, as well.

A selective number of derechos were extracted from the dataset with the intention of providing an estimate of the insured loss due these windstorms. Insured losses from many derechos and derecho families were found to exceed \$100 million dollars with one event (31 May 1998) nearing \$0.5 billion in estimated insured losses. These estimated losses are comparable to some of the U.S.'s most noteworthy hurricanes in the last 18 yr and are equivalent to the most damaging tornadoes in the U.S. history (Brooks and Doswell 2001). According to Fujita and Wakimoto (1981), derechos have exceeded \$1 billion dollar threshold in the past; however, in this study no events inducing this amount of economic impact were identifiable do to constraints imposed by the data and procedures employed. Derecho damage tallies are likely to be even higher than that measured in this study as no estimate was provided for noninsured damages or governmental expenditures, since some states that were impacted by derechos were not

included in the damage estimates, and because several of the most extreme derechos in the past 18 yr were not included in the damage analysis. Further, the economic impact due to derecho-induced forest blowdowns is often indeterminate and is therefore typically excluded from the loss estimates. In one case (15 July 1995), an official estimate suggested that over \$230 million in board timber was lost due to a derecho.

Future study should try to extend the climatological record to increase our understanding of how these events form and where they most frequent. A considerable effort should be made to increase the amount of in-depth loss investigations into future derechos in order to obtain meaningful estimates of actual economic impacts produced by these windstorms. For example, detailed studies into the 1988 drought (Riebsame et al. 1991), Hurricane Andrew (Pielke 1995), and the Great Flood of 1993 (Changnon 1996) have assisted in creating a new awareness of data problems and have improved the estimating procedures associated with each of these perils (Changnon 2003). As suggested by Changnon (2003), the nation needs a concerted effort, and a continuing program, to routinely assess and measure the losses from weather extremes, including derechos, in order to adequately monitor the ever-growing impact of weather disasters, improve mitigation efforts, and make informed decisions on policies that address hazard issues.

In summary, the results of this analysis indicate that derechos can be as hazardous and are comparable in magnitude to most U.S. tornadoes and hurricanes. The study has attempted to inform scientists, emergency managers, insurers, and the public on the severity of derechos so that they may take steps to mitigate the potential future hazards of these tremendous windstorms.

ACKNOWLEDGEMENTS

Thanks to Drs. Thomas Mote and Mace Bentley for providing insightful comments that improved the initial version of the manuscript, Jamie Dyer for providing an analysis routine, Dr. Mace Bentley and Michael Coniglio for the availability of their derecho datasets, and Gary Kerney and Jim Welsh for supplying the PCS data and answering many questions regarding the collection of the data. Finally, sincere thanks to Emily Boyd who graciously shared her "Boundary Waters" derecho account and answered numerous questions about the event as well as provided pictures of the damage. This research was supported by a cooperative agreement between the USDA Forest Service and the University of Georgia.

REFERENCES

- Ashley, W. S., unpublished research: An Examination into Non-meteorological Influences on the Climatology of Derecho-producing Convective Systems in the United States. [Available online at http://shrmc.ggy.uga.edu/publications/StatisticalPaper.pdf]
- Ashley, W. S., M. L. Bentley, T. L. Mote, and J. L. Dyer, 2003: A preliminary investigation into derecho families. 28th Annual Meeting of the National Weather Association, Jacksonville, FL. [Available online at http://shrmc.ggy.uga.edu/publications/2003NWA_WalkerPoster.pdf]
- Bentley, M.L., and T. L. Mote, 1998: A climatology of derecho-producing mesoscale convective systems in the central and eastern United States, 1986–95. Part I: Temporal and spatial distribution. *Bull. Amer. Meteor. Soc.*, **79**, 2527–2540.
- Bentley, M.L., and T. L. Mote, 2000a: Synoptic-scale conditions associated with derecho producing mesoscale convective systems in the cool season. *Phys. Geog.*, 21, 21-37.
- Bentley, M.L., and T. L. Mote, 2000b: A Reply to: Comments on "A climatology of derecho producing mesoscale convective systems 1986 - 1995, Part I: Temporal and spatial distribution." *Bull. Amer. Meteor. Soc.*, 81, 1054-1057.
- Bentley M.L., and J.A. Sparks, 2003: A 15 yr climatology of derecho-producing mesoscale convective systems over the central and eastern United States. *Clim. Research.*, 24, 129-139.
- Bentley, M.L., T. L. Mote, and S. F. Byrd, 2000: A synoptic climatology of derecho producing mesoscale convective systems in the north-central Plains. *Int. J. Climatology.*, 20, 1329-1349.
- Bentley, M.L., T. L. Mote, and P. Thebpanya. 2002: Using Landsat to identify thunderstorm damage in agricultural regions. *Bull. Amer. Meteor. Soc*, 83, 363– 376.
- Bernardet, L.R., and W.R. Cotton, 1998: Multiscale evolution of a derecho-producing mesoscale convective system. *Mon. Wea. Rev.*, **126**, 2991-3015.
- Boruff, B. J., J. A. Easoz, S. D. Jones, H. R. Landry, J. D. Mitchem, and S. L. Cutter, 2003: Tornado hazards in the United States. *Climate Research*, **24**, 103-117.
- Breining, G., 2000: Boundary Wathers: The fire next time. *Minnesota Conservation Volunteer*, Minnesota Department of Natural Resources, May-June. [Available online at http://www.dnr.state.mn.us/volunteer/mayjun00/blowdown.html]

- Brooks, H. E., and C.A. Doswell, III, 2001: Normalized damage from major tornadoes in the United States: 1890–1999. *Wea. Forecasting*, **16**, 168–176.
- Changnon, S. A., 1996: Losers and winners: A summary of the flood's impacts. *The Great Flood of 1993*, S. Changnon, Ed. Westview Press, 276-299.
- Changnon, S. A. 1999: Data and approaches for determining hail risk in the contiguous United States. J. Appl. Met., **38**, 1730–1739.
- Changnon, S.A. 2001: Damaging Thunderstorm Activity in the United States. *Bull. Amer. Meteor. Soc.*, **82**, 597–608.
- Changnon, S.A. 2003: Measures of Economic Impacts of Weather Extremes. *Bull. Amer. Meteor. Soc.*, **84**, 1231–1235.
- Changnon S.A, D. Changnon, and G. Hewings, 2001: Losses caused by weather and climate extremes: A national index for the U.S. *Phys. Geogr.*, **22**, 1-27.
- Coniglio, M.C., and D.J. Stensrud, 2004: On the climatology of derechos. Accepted for publication, *Wea. Forecasting*.
- Coniglio, M. C., Stensrud, D. J., and M. B. Richman, 2004: An observational study of derecho-producing convective systems. *Wea. Forecasting*, **19**, 320–337.
- Curran, E. B., R. L. Holle, and R. E. López, 2000: Lightning casualties and damages in the United States from 1959 to 1994. *J. Climate*, **13**, 3448–3464.
- Davis, J. C., 1986: *Statistics and Data Analysis in Geology*. 2d ed., John Wiley and Sons, 656 pp.
- Doswell, C.A., III, 1994: Extreme convective windstorms: Current understanding and research. Rep. of the Proceedings (1994) of the U.S.-Spain Workshop on Natural Hazards (Barcelona, Spain, 8-11 June 1993), J. Corominas and K.P. Georgakakos, Eds., pp. 44-55. [Available from the Iowa Institute of Hydraulic Research, University of Iowa, Iowa City, Iowa 52242].
- Doswell, C.A., III, and D.W. Burgess, 1988: On some issues of United States tornado climatology. *Mon. Wea. Rev.*, **116**, 495-501.
- Evans, J.S., and Doswell, C.A., III, 2001: Examination of derecho environments using proximity soundings. *Wea. Forecasting*, **16**, 329–342.
- Fujita, T.T., 1978: Manual of downburst identification for project NIMROD. SMRP Res. Paper No. 156, Univ. of Chicago, NTIS Accession No. N78-30771/7GI, 104 pp.

- Fujita, T. T., 1985: The Downburst Microburst and Macroburst. Univ. of Chicago Press, 122 pp.
- Fujita, T.T., and R.M. Wakimoto, 1981: Five scales of airflow associated with a series of downbursts on 16 July 1980. Mon. Wea. Rev., 109, 1438-1456.
- Gale, J.J., Gallus, W.A., Jungbluth, K.A. 2002: Toward improved prediction of mesoscale convective system dissipation. *Wea. Forecasting*, **17**, 856–872.
- Golden, J. H. and J. T. Snow, 1991. Mitigation against extreme windstorms. *Rev. Geophy.*, **29**, 477-504.
- Hart, J. A., 1993: SVRPLOT: A new method of accessing and manipulating the NSSFC severe weather database. Preprints, 17th Conf. Severe Local Storms, St. Louis, MO, Amer. Meteor. Soc., 40-41. [Software available online at http://www.spc.noaa.gov/software/svrplot2/]
- Hinrichs, G., 1888: Tornadoes and derechos. Amer. Meteor. Journal, 5, 341-349.
- Insurance Services Office, Inc., 2004: *Catastrophe loss estimate procedure description*. Property Claim Services, 7pp. [Available from Gary Kerney via email at GKerney@iso.com]
- Johns, R. H., 1982: A synoptic climatology of northwest flow severe weather outbreaks. Part I: Nature and significance. *Mon. Wea. Rev.*, **110**, 1653-1663.
- Johns, R. H., 1984: A synoptic climatology of northwest flow severe weather outbreaks. Part II: Meteorological parameters and synoptic patterns. *Mon. Wea. Rev.*, **112**, 449-464.
- Johns, R. H., 1993: Meteorological conditions associated with bow echo development in convective storms. *Wea. Forecasting.*, **8**, 294-299.
- Johns, R. H., and J. S. Evans, 2000: Comments on "A climatology of derecho producing mesoscale convective systems 1986 - 1995, Part I: Temporal and spatial distribution." *Bull. Amer. Meteor. Soc.*, 81, 1049-1054.
- Johns, R. H., and W. D. Hirt, 1983: The derecho: A severe weather producing convective system. *Preprints, 13th Conf. on Severe Local Storms*, Tulsa, OK, Amer. Meteor. Soc., 178-181.
- Johns, R. H., and W. D. Hirt, 1987: Derechos: widespread convectively induced windstorms. *Wea. Forecasting*, **2**, 32-49.
- Johns, R. H., K. W. Howard, and R. A. Maddox, 1990: Conditions associated with longlived derechos - An examination of the large-scale environment. *Preprints*, 16th

Conf. Severe Local Storms, Kananaskis Park, AB, Can., Amer. Meteor. Soc., 408-412.

- Leuschen, T, T. Wordell, M.A. Finney, D. Anderson, T. Aunan and P. Tiné. 2000. Fuels risk assessment of blowdown in Boundary Waters Canoe Area Wilderness and adjacent lands. Superior National Forest, Duluth, MN, USA. [Available online at http://www.superiornationalforest.org/july4thstorm1999/bwcara/bwcawra.html]
- National Research Council, 1999: *The costs of natural disasters: A framework for assessment*. National Academy Press, 68 pp.
- Office of the President, 2004: *Economic report of the president*. U.S. Government Printing Office, Washington, DC, 417 pp. [Available online at http://www.gpoaccess.gov/eop/]
- Parke, P. S. and N. J. Larson, 1999: *The boundary waters windstorm of July 4, 1999*. NWS, Duluth, MN. [Available online at http://www.crh.noaa.gov/dlh/science/]
- Peterson, C. J., 2000: Catastrophic wind damage to North American forests and the potential impact of climate change. *Science of the Total Environment*, **262**, 287-311.
- Pielke, R. A., Jr., 1995: Hurricane Andrew in South Florida: Mesoscale weather and societal responses. ESIG, National Center for Atmospheric Research, Boulder, CO, 156 pp.
- Pielke, R. A., and C. W. Landsea, 1998: Normalized hurricane damages in the United States, *Wea. Forecasting*, **13**, 621–631.
- Price, C. G., and B. P. Murphy, 2002: Lightning activity during the 1999 Superior derecho. *Geophys. Res. Lett.*, **29**, 57-1
- Riebsame, W. E., S. A. Changnon, and T. Karl, 1991: Drought and Natural Resources Mangement in the United States: Impacts and Implications of the 1987-1989 Drought. Westview Press, 174 pp.
- Riebsame, W. E., H. F. Diaz, T. Moses, and M. Price, 1986: The social burden of weather and climate hazards. *Bull. Amer. Meteor. Soc.*, **67**, 1378-1388.
- Rotunno, R., J. B. Klemp, and M. L. Weisman, 1988: A theory for strong, long-lived squall lines. *J. Atmos. Sci.*, **45**, 463-485.
- Schaefer, J. T., S. J. Weiss, and J. J. Levit, 2003: The frequency of severe thunderstorm winds over the contiguous United States. 11th International Conf. On Wind Engineering, Lubbock, TX. 8 pp.

- NCDC, 1986-2003: *Storm Data*. **28-45** [Available from National Climatic Data Center, Federal Building, Ashville, NC 28801.]
- Robinson, G. R., and J. Zappieri, 1999: Biodiversity policy in time and space: Lessons from divergent approaches to salvage logging on public lands. *Conservation Ecology*, **3.** [Available online at http://www.ecologyandsociety.org/vol3/iss1/art3/]
- Tropical Prediction Center, 2004: NHC/TPC archive of past hurricane seasons: Hurricane Season Tropical Cyclone Reports. [Available online at http://www.nhc.noaa.gov/pastall.shtml]
- Wakimoto, R.M., 2001: Convectively driven high wind events. Meteor. Monogr., 7, Amer. Meteor. Soc., 255-298.
- Weiss, S.J., J.A. Hart, and P.R. Janish, 2002: An examination of severe thunderstorm wind report climatology: 1970-1999. *Preprints, 21st Conf. Severe Local Storms*, San Antonio, TX, Amer. Meteor. Soc., 446-449.
- Weisman, M. L., 1992: The role of convectively generated rear-inflow jets in the evolution of long-lived mesoscale convective systems. J. Atmos. Sci., 49, 1826-1847.
- Weisman, M. L., 1993: The genesis of severe, long-lived bow echoes. J. Atmos. Sci., 50, 645-670.

Table 1. Criteria used to identify derechos for this study.

1	There must be a concentrated area of convectively induced wind gusts greater $1 + 26$
1	than 26 m s ⁻¹ that has a major axis length of 400 km or more (unless a land constraint necessitates using a shorter distance).
	The wind reports must have chronological progression, either as a singular swath
2	(progressive) or as a series of swaths (serial), and nonrandom pattern of
	occurrence by temporally mapping the wind reports of each event.
3	No more than 2.5 hr can elapse between successive wind reports with no more
5	than 2° of latitude and longitude separating successive wind reports.
4	The associated MCS, as indicated by surface pressure and wind fields, must have
	temporal and spatial continuity.
5	Multiple swaths of damage must be part of the same MCS as indicated by
	examining available radar data.

Table 2. The number of derechos, fatalities, and injuries for the 18-yr period of record. Included are deaths and injuries from thunderstorm winds during years in which tallies were available in *Storm Data*. Italicized statistics indicate that the summary figures provided are for an 11-yr period. Asterisks indicate preliminary data.

	Derechos			Thunderstorm Winds	
Year	Events	Deaths	Injuries	Deaths	Injuries
1986	10	6	134	-	-
1987	14	8	113	-	-
1988	2	0	3	-	-
1989	15	13	126	-	-
1990	10	7	196	-	-
1991	11	6	157	-	-
1992	12	2	136	-	-
1993	13	2	154	25	461
1994	21	6	93	15	337
1995	31	18	212	38	473
1996	24	11	142	23	335
1997	25	13	72	37	425
1998	42	21	606	41	860
1999	32	14	146	29	325
2000	31	10	87	25	296
2001	26	9	123	17	341
2002	29	6	42	17	287
2003	29	1	63	19*	226*
Sum:	377	153	2605	286	4366
Mean:	20.9	8.5	144.7	26	396.9
Max:	42	21	606	41	860
Min:	2	0	3	15	226

Year	Derechos	Hurricanes	F0 and F1 Tornadoes	F0, F1, and F2 Tornadoes
1986	6	8	0	10
1987	8	0	2	11
1988	0	4	3	16
1989	13	37	9	21
1990	7	0	2	9
1991	6	15	8	12
1992	2	23	3	5
1993	2	3	6	19
1994	6	8	2	9
1995	18	23	3	12
1996	11	48	3	9
1997	13	2	7	14
1998	21	5	2	17
1999	14	60	6	14
2000	10	1	1	5
2001	9	0	5	19
2002	6	0	6	22
2003	1	17	3	5
Sum:	153	254	71	229

Table 3. The number of fatalities due to derechos, hurricanes, F0 and F1 tornadoes, and F0, F1, and F2 tornadoes for the 18-yr period utilized in this study.

Table 4. Estimated insured losses due to catastrophic derechos identified in this study. A derecho or series of derechos is indicated for each catastrophe. Asterisks indicate that two separate derechos occurred on the same day and are included in the same catastrophe damage estimate. Parenthetical state identifications designate states that were not included in the PCS or *Storm Data* estimates but were impacted by the derecho. Estimated (insured and uninsured) property damage totals from all perils for the corresponding PCS catastrophe date were constructed from *Storm Data* for 1996-2002 events. All estimates account for inflation and are adjusted to 2003 dollars.

Derecho Event(s)	States Affected	Damage Estimate (Millions of \$)	
()		PCS	Storm Data
6-Jul-1987	IL, IN, KY, MO	43	-
4-May-1989	OK, TX (LA)	180	-
22-May-1989	AR, KS, MO, OK	20	-
2-Jul-1989	LA, OK, TX (AR)	61	-
20-Nov-1989	CT, DE, MD, NJ, NY, PA	74	-
7-Jul-1991	IN, MI, OH, WI (IA, NY, PA)	77	-
2-Jul-1992	IL, IN (IA, MO)	37	-
1-May-1993	TX (NM)	48	-
4-Jun-1993	IL, IN, KY, MO, VA, WV (NC, TN)	78	-
10-Jul-1993	OH (WV, PA)	42	-
31-May-1994	UT (CO, WY)	42	-
1-Jul-94	KS, NE (OK)	48	-
4-Apr-95	CT, MA, NJ, NY	69	-
15-Jul-95	MA, NY, PA	75	-
24-Jul-95	OK (AR, KS)	63	-
21-May-96	CT, MA, RI (NJ, NY)	39	5
6-Aug-96	MN, WI (IA, MI, NE, SD)	23	3
29-Oct-96	IL, IN, OH (IA, MI, WI)	68	7
19-May-97	PA (OH, NY)	28	1
31-May-98	MI, MN, WI (IA, NY)	432	455
4-Jun/5-Jun/6-Jun-98	AL, AR, GA, MS, TN, TX	191	18
18-Jul/20-Jul/21-Jul-98	IN, MI, OH, WI (MN, PA)	98	58
*7-Sep-98	CT, MD, MI, NH, NJ, NY, PA, VT, WV	252	203
10-Nov-98	IL, IN, MI, MO, OH (AR, MS, TN, TX, OK)	98	12
26-Apr-99	AR, LA, OK, TX	162	2
23-Jul/25-Jul-99	MI, MN, WI (SD)	103	3
30-Jul-99	MI, WI (MN)	92	4
*9-May-00	IL, IN, MI, OH (MO)	106	19
18-May-00	CT, NJ, NY, PA (MA)	79	3
16-Feb-01	AL, GA, LA, MS	176	27
27-May-01	KS, OK (TX)	98	28
*9-Mar-02	IA, IL, KS, MO, NY, OH, PA, WV	137	24
7-Apr/8-Apr-02	LA, MS	20	1

Table 5. The most damaging hurricanes that have directly impacted the contiguous U.S. from 1986-2003 in comparison to the most damaging derechos identified in this study utilizing the procedures outlined in the methodology. Cat. indicates the intensity (using the Saffir-Simpson Hurricane Scale) of each hurricane as it made landfall or approached the coast (for non-landfalling hurricanes). All estimates account for inflation and are adjusted to 2003 dollars.

Year	Storm	Cat.	PCS Estimate (Millions Of \$)
1992	Andrew	5	18,985
1989	Hugo	4	3,993
1995	Opal	3	2,411
1999	Floyd	2	2,117
1996	Fran	3	1,803
2003	Isabel	2	1,685
1998	Georges	2	1,264
1991	Bob	4	766
2002	Lili	1	437
1998	31-May	-	432
1995	Erin	1	431
1998	Bonnie	3	394
1998	*7-Sep	-	252
1998	4-Jun/5-Jun/6-Jun	-	191
1989	4-May	-	180
2001	16-Feb	-	176
1999	26-Apr	-	162
1996	Bertha	2	152
2002	*9-Mar	-	137
1999	Irene	1	108

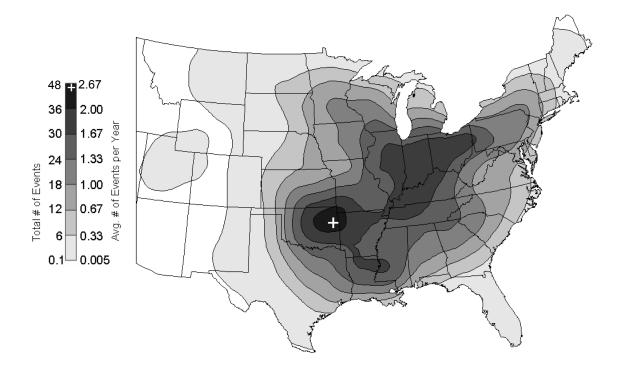
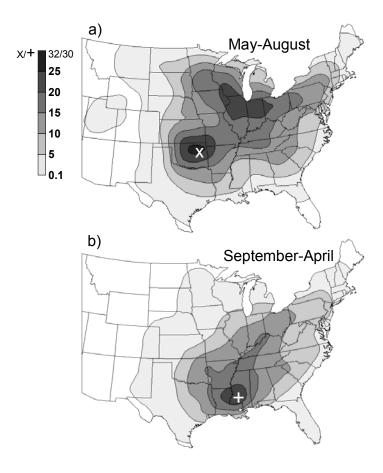
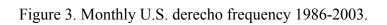
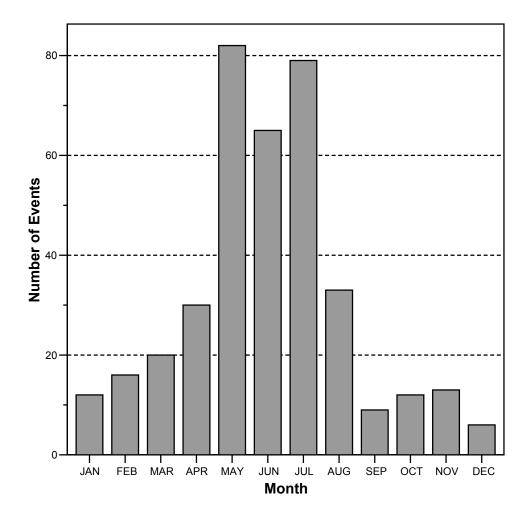


Figure 1. The frequency of U.S. derechos 1986-2003. Symbol indicates the maximum value before interpolation.

Figure 2. The seasonal frequency of U.S. derechos 1986-2003. Symbols indicate the maximum value before interpolation.











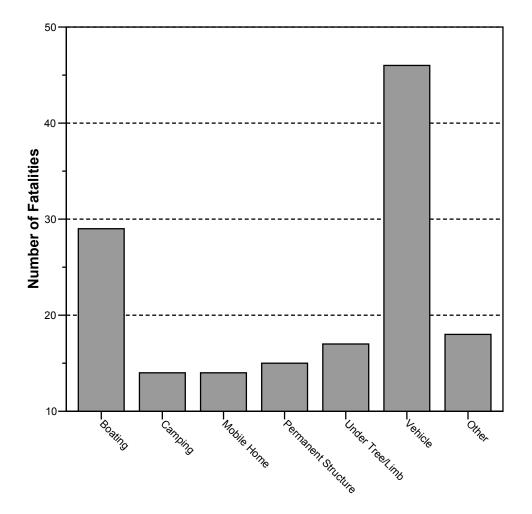


Figure 5. 1986-2003 derecho fatalities as classified by location of occurrence or type of death.

Figure 6. The distribution of U.S. derecho fatalities. Symbol indicates the gridded maximum value before interpolation.

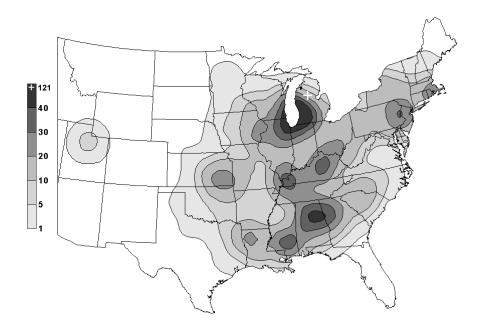


Figure 7. 1986-2003 derecho injuries as classified by location of occurrence or type of death. Only those injuries that were classifiable based on *Storm Data* descriptions are provided.

